# **Basildon Local Highway Panel Meeting Agenda**

9<sup>th</sup> October 2014 10:30 AM Committee Room 4, County Hall

Chair Cllr Keith Bobbin

Panel Cllr Kay Twitchen, Cllr Tony Hedley, Cllr Malcolm Members Buckley, Cllr Kerry Smith, Cllr William Archibald, Cllr

Mark Ellis, Cllr Melissa McGeorge, Cllr Nigel Le Gresley

Other Attendees Rob Macdonald- Highway Liaison Officer, Will Price – Highway Liaison Officer, Anthony Buston Senior

Transport Strategy and Engagement Officer, Beverley Gould – Principal Transport Strategy and Engagement Officer, Peter Wright - Design and Consultancy Manager

Essex Highways

Time		Item	Lead:	Papers:
	1	Welcome and Introductions	Chair	Verbal
	2.	Declarations of Interest	Chair	Verbal
	3.	Minutes of meeting held on 30 <sup>th</sup> September 2014 to be agreed as correct record	Chair	Attached
	4.	Basildon District Approved Scheme List	Chair	Attached
	5.	High Road North – Scheme Update	WP	Attached
	6.	Highways Improvements Programme - Schemes for Consideration 2014-15	WP	Attached
	7.	Highway Improvements Programme - Arrangements for 2015-16 Programme and Potential Schemes for Reference		
	8.	A.O.B.	Chair	Verbal
	9.	Date of next meetings	Chair	Verbal

#### **Basildon District Approved Scheme List** Key: **Completed schemes Cancelled schemes** For Discussion Design СМА Works Reference Task Name Finish Cost Code **Allocated Budget** approved Description Number 2012/13 Budget Casualty reduction DC1218 Wed 07/08/13 17/07/2012 LBAS001001 £33,000.00 B1464 Timberlog Lane\_ Barstable measures Market Road \_ Market Avenue\_ DC1277 Tue 04/02/14 14/08/2012 LBAS002001 Traffic calming £25,000.00 Wickford VAS sign DC1278 £12,000.00 Tye Common Road\_Billericay Mon 15/04/13 14/08/2012 LBAS002003 installation Signage works DC1279 Fourth Avenue\_ Shotgate Thu 08/08/13 14/08/2012 LBAS002004 £300.00 (inc. design) Signage works DC1280 Castledon Road\_ Wickford Thu 08/08/13 14/08/2012 LBAS002005 £500.00 (inc. design) Signing and Lining Brightside School\_ Upland Road\_ DC1281 Thu 08/08/13 14/08/2012 LBAS003001 £3,000.00 works (inc. design) Billericay B1007 Noak Hill Rd jw Wash Rd Casualty reduction DC1230 Wed 07/08/13 14/08/2012 LBAS001002 £20,000.00 West\_ Noak Hill measures DC1607 Fri 07/11/14 Valence Way Footway 14/01/2013 LBAS003004 Footway (new) £115,000.00 A176 Basildon to Billericay Cycleway DC1608 On Hold £255,000.00 14/01/2013 LBAS004001 improvements Cycleroute Church Road \_Holy Cross Church Cycleway DC1609 Fri 28/03/14 14/01/2013 LBAS004005 £30,000.00 improvements to Tractor Plant Potential ITS0030 Ballards Walk, St Nicholas investigation / IT005 Fri 25/10/13 14/01/2013 LBAS001004 £5,000.00 Lane junction improvement to signal operation. Development of ITS0029 A127\_A132 Nevendon IT684 Mon 14/04/14 14/01/2013 LBAS007001 new SCOOT £5,000.00 Interchange srategies Staneway \_ Mandeville Way DC1616 n/a 14/01/2013 LBAS002008 Feasibility £10,000.00 (design only) Bus stop Durham Road\_ Laindon Fri 28/03/14 14/01/2013 LBAS005003 £10,000.00 improvements Installation of ITS0046 ITS0046 A130 Northbound VMS To be discussed 12/02/2013 LBAS002012 Variable Message £95,000.00 Sign Design, supply and ITS0031 A127 Between A128 and installation of Tue 20/01/15 £95,000.00 IT688 14/01/2013 LBAS002014 **B148 VMS** Variable Message sign. Bus stop Bramble Tye, Noak Bridge Tue 18/03/14 14/01/2013 LBAS005002 £10,000.00 improvements DC1605 Fri 04/04/14 £60,000.00 Vicinity of Brightside Sch 14/01/2013 LBAS003003 Footway (new) Wickford Infant and Junior School route DC1610 Sun 09/03/14 LBAS006001 £4,700.00 14/01/2013 improvements Schools School route DC1612 **Cherry Tree Primary** Fri 28/02/14 14/01/2013 LBAS006005 £2,950.00 improvements South Green Infant AND Junior School route DC1613 Tue 06/01/15 14/01/2013 LBAS006006 £3,540.00 Schools improvements School route DC1614 **Brightside Primary** Wed 22/01/14 14/01/2013 LBAS006007 £1,180.00 improvements

-						
DC1673	Quilters Inf and Juniors	Fri 24/01/14	14/01/2013	LBAS006004	Signage works (inc. design)	£1,000.00
DC1674	Ghyllgrove Inf and Juniors	To be discussed	14/01/2013	LBAS006008	School route improvements	£2,360.00
DC1676	Bus Stop 1500PITS6 St Margarets School	Thu 05/02/15	14/01/2013	LBAS006010	Bus stop improvements	£2,750.00
	Alicia Avenue_ Shotgate	Thu 31/10/13	14/01/2013	LBAS005001	Bus stop improvements	£3,800.00
DC1611	Sunnymede Infant AND Junior Schools	Sat 29/03/14	14/01/2013	LBAS006002	School route improvements	£2,950.00
	MoteHill	n/a	14/01/2013	LBAS****	New walls on estate	£20,000.00
DC1677	Clay Hill Road	Fri 03/10/14	01/03/2013	LBAS002011	Traffic calming	£30,000.00
DC1606	Bridge Street_ Noak Bridge	n/a	01/03/2013	LBAS002007	Priority working and raised table.	£70,000.00
DC1624	Western Road Billericay	Tue 31/12/13	01/03/2013	LBAS002010	VAS sign installation	£13,000.00
DC1752	A176 Noak Hill Rd j_w Wash Rd West_ Noak Hill	Thu 08/08/13	02/03/2013	LBAS001005	Trial holes	£1,000.00
	Perry St Br 1	19/12/2013	04/03/2013	LBAS003006	Harden missing links in bridleway with granite so suitable for horses	£10,000.00
DC1675	1500PITS5 St Margarets School	Wed 04/03/15	04/03/2013	LBAS006009	Transport - School crossing patrols	£750.00
2013/14 A	pproved					
DC	Hornsby Way	Fri 25/07/14	21/05/2013	LBAS002015	Raised tables to stop drag racing	£40,000.00
DC1819	Athelstan Gardens, Wickford	Fri 13/06/14	27/03/2013	LBAS131018	Waiting restrictions	£13,300.00
DC1820	Valence way, Laindon	Thu 05/03/15	27/03/2013	LBAS131019	Waiting restrictions	£8,700.00
DC1830	Vange Primary School _ Extend TRO	Mon 04/05/15	23/07/2013	LBAS131013	Extend existing TRO	£2,000.00
	King Court, King Edward Road _ Laindon	n/a	23/07/2013	LBAS003002	Install zebra crossing to allow resident to access shops	£40,000.00
	A132 Eastmaye SOuthmayne jw A1321 Broadmayne and Ashlyns CR Scheme feasibility and design	Jan-14	23/07/2013	LBAS003003	Feasibility and Design	£1,000.00
DC1829	Billericay Station, Paint Bay	Tue 03/03/15	23/07/2013	LBAS131004	Paint bus bay lines	£2,000.00
DC1589	B1007 Staneway jw High Road Langdon Hills CR Scheme Feasibility and design	Tue 06/08/13	23/07/2013	LBAS001006	Casualty reduction measures	£2,000.00
DC1934	B1007 Staneway jw High Road Langdon Hills CR Scheme	Fri 07/11/14	30/09/2013	LBAS001006	Casualty reduction measures	£52,500.00
	Noak Hill Road j/w Wash Road	Thu 30/10/14	30/09/2013	LBAS001002	Revised design to replace experimental TRO for no right turn	£3,500.00
	Dunton Roundabout	Tue 30/09/14	30/09/2013	LBAS131007	Casuality reduction scheme	£15,200.00

	1	1		ı	1	
	Eastmayne	Mon 26/01/15	30/09/2013	LBAS131008	Casuality reduction scheme	£20,500.00
	Uppermayne j/w St Nicholas Lane	Mon 26/01/15	30/09/2013	LBAS131009	Casuality reduction scheme	£21,500.00
2014/15 App	roved					
	Basildon Hospital, Nethermayne	to be programmed	24/02/2014	LBAS142013	New signals and CCTV - pre approved prior to new years budget	£70,000.00
	Laindon Road, Billericay	28/11/2014	24/02/2014	LBAS132030	Reposition existing school sign with school plate and install children going to School sign with school plate - pre approved prior to new years budget	£2,000.00
	London Road, Billericay	to be programmed	24/02/2014	LBAS142001	Installation of tall poles to the London Road crossing - pre approved prior to new years budget	£50,000.00
	Stonechat Road, Greens Farm Lane, Billericay	to be programmed	24/02/2014	LBAS145001	Raised kerbs pre approved prior to new years budget	£4,850.00
	Burnt Mills Rd	to be programmed	24/02/2014	LBAS145002	Hard standing, kerbs and infrastructure pre approved prior to new years budget	£4,850.00
	Ashlyns J/w Mill Green Road, Pitsea	Mon 09/11/15	28/05/2014	LBAS141002	Preliminary design and investigation costs estimate	£3,000.00
	Janet Duke School, Basildon	Thu 07/05/15	28/05/2014	LBAS142034	Implementation costs for crossing	£150,000.00
	Salcott Crescent	Thu 23/07/15	28/05/2014	LBAS142002	Install staggered barriers either side of Salcott Crescent	£10,000.00
	Church St j/w Noak Hill Rd	Fri 22/05/15	28/05/2014	LBAS142025	1) Install 1 30mph/50mph sign and post. 2) Add 1 50mph sign to back of existing 30mph signage 3) Install 1 No. Gateway (as per South Green Gateway signage and posts at Parish boundary	£5,000.00
	A13	Wed 21/01/15	28/05/2014	LBAS142016	Investigate and review Layby	£5,000.00

The Paddocks, Pound Lane	Thu 21/08/14	28/05/2014	LBAS142028	Signage - already designed	£475.00
Basildon - TBC	to be programmed	28/05/2014	LBAS142030	Funding towards cycling schemes once review is complete	£100,000.00
Great Burstead and South Green, Little Burstead, Ramsden Bellhouse, Ramsden Crays, South Hanningfield	to be programmed	28/05/2014	LBAS145003	Phase 1 -Poles, flags, timetable frames, removing old infrastructure, installing new infrastructure, inserting TT graphics	£31,373.00
Billericay	to be programmed	28/05/2014	LBAS145004	Phase 2 - Poles, flags, timetable frames, removing old infrastructure, installing new infrastructure, inserting TT graphics	£54,790.00
Basildon inc Wickford	to be programmed	28/05/2014	LBAS145005	Phase 3 - Poles, flags, timetable frames, removing old infrastructure, installing new infrastructure, inserting TT graphics. Phase 3 not to start until one and two completed. Final confirmation of Phase 3 to be taken back to LHP	£248,196.00
outside Basildon Schools	Fri 13/03/15	28/05/2014	LBAS142029	Review/ feasibility study into 20 mphs outside schools in Basildon	£15,000.00
Ashlyns J/w Mill Green Road, Pitsea	Mon 09/11/15	09/07/2014	LBAS141004	Providing a right turn lane to facilitate turning movements from Ashlyns into Mill Green Road and reduce collisions.	£30,000.00
District Wide	Ongoing	09/07/2014	LBAS141005	Funding for casualty reduction site investigations at forthcoming identified cluster sites.	£16,000.00
Gaywood, Laindon	Fri 16/01/15	09/07/2014	LBAS142041	Re-positioning the staggered posts to accommodate a wheelchair or mobility vehicle	£5,000.00

_						
	Eastfield Road into Wash Road at Noak Bridge	To be discussed	09/07/2014	LBAS142040	Feasibility design study to improve the junction layout so that it allows obstruction free progress for public service vehicles, and safe refuge for pedestrians.	£7,500.00
	High Road North, Laindon	Thu 06/08/15	09/07/2014	LBAS142021	1) The removal of the existing chicane and the installation of two new humps 2) Improve visibility & rationalisation of the existing hump warning & 7.5ton prohibition signs at either end of the scheme.	£15,000.00
	Eastgate layby (Asda end Southernhay)	Mon 30/03/15	09/07/2014	LBAS142008	Feasibility study to install a clearway along Southernhay therefore reducing ilegal parking in the layby and improving traffic flow.	£3,000.00
	A129 Southend Road / Bakers Farm Close, Wickford	To be discussed	09/07/2014	LBAS142036	Convert existing uncontrolled crossing to a zebra crossing. The pv2 score meets the criteria. Existing width of crossing is 2.4m so just falls within the minimum width of a zebra crossing.	£35,000.00
	Hillside Road/Langemore Way junction, Billericay	Fri 16/01/15	09/07/2014	LBAS142038	Investigation/ Study/ Design for utilisation of S106 Funds	£1,000.00
	Bus stop IM198, Eastfield Road, Basildon j/w Wash Road	to be programmed	09/07/2014	LBAS145006	Unofficial temporary bus stop to be formally recognised and marked and redundant stop to be removed.	£7,500.00

	Bus stop : IM968 Sun Corner Billericay	to be programmed	09/07/2014	LBAS145007	Reposition the bus cage to line up with the current bus stop, remove 9 of the departure dotted yellow lines to shorted the cage and lengthen the cage by 9 lines to make the cage 21m again	£1,500.00
	Bus stop IM452, Wickford Railway Station	to be programmed	09/07/2014	LBAS145008	Overcome the issue of buses being issued with parking tickets as follows: Lengthen current bus stop cage by 10 m to the road between Station Court and the day nursery. Mark section next to the station as a Bus stop with the furthest section as Bus Stand	£1,500.00
	The Meads, Basildon	Wed 25/02/15	09/07/2014	LBAS142039	Design and install noise barrier	£77,000.00
Revenue	Dunton Roundabout De	23/07/2013	23/07/2013	LBAS131007	CR scheme- Feasibility and design	£1,000.00
Revenue	Eastmayne CR Scheme	23/07/2013	23/07/2013	LBAS131008	CR scheme- Feasibility and design	£1,000.00
Revenue	Uppermayne CR Scheme	23/07/2013	23/07/2013	LBAS131009	CR scheme- Feasibility and design	£1,000.00
Revenue	Gt Knightleys Tactile Pave	Scheme cancelled	23/07/2013	LBAS131012	Tactile Paving	£1,000.00
Revenue	Church Rd j_w Southend Rd	Fri 30/05/14	23/07/2013	LBAS131015	Feasibility and design of a designated right hand turn	£2,000.00
Revenue	Markhams Chase- Janet Duke School	Thu 08/08/13	23/07/2013	LBAS131011	Guardrail	£1,000.00
Revenue DC1833	Kennel Lane_ Billericay_ HGV Sign	Tue 02/06/15	23/07/2013	LBAS131017	HGV advanced warning signage design	£800.00
Revenue	Markhams Chase- Janet Duke School _TRO ammend	Mon 01/06/15	23/07/2013	LBAS131016	TRO amendment on school keep clear markings and PV2 survey	£5,000.00
Revenue DC216	Basildon District - Waiting Restrictions	23/07/2013	27/03/2013	LBAS002009	Feasibility	£22,000.00
					•	

		I	1	Τ	Inva . I	
					PV2 survey to	
		/ /			ascertain if	
Revenue		11/12/2013			location suitable	£900.00
	A420 Carabara d Danad		20/00/2012	L D A C 4 2 2 0 2 0	for crossing	
	A129 Southend Road		30/09/2013	LBAS132020	facility.	
					Design of black	
Revenue		30/04/2014			and white	£800.00
	The Paddocks, Pound Lane		20/00/2012	LBAS132021	directional	
	The Faddocks, Found Lane		30/09/2013	LBA3132021	signage.  Design of 20mph	
Revenue	Brightside, Billericay	Tue 30/09/14	20/00/2012	LBAS132022		£3,000.00
			30/09/2013	LBA3132022	zone Design and	
Revenue	High Road North, Laindon	Wed 30/04/14	30/09/2013	LBAS132023	feasibility study	£2,500.00
	riigii Noad Nortii, Laiildoii		30/03/2013	LDA3132023	Design and	
Revenue	Dry Street, Basildon	Fri 11/04/14	30/09/2013	LBAS132024	feasibility study	£2,500.00
Revenue	Dry Street, Basildon	11/12/2013		LBAS132025	Speed survey	£250.00
Revenue	Forest Glade, Laindon	11/12/2013		LBAS132026	speed survey	£250.00
Revenue	Nightingales, Laindon	11/12/2013		LBAS132027	speed survey	£250.00
Revenue	Highview Avenue, Laindon	11/12/2013		LBAS132028	speed survey	£250.00
	0 10.110, 11.1100.1	_,,	5,12,2013		Design for zebra	1230.00
Revenue	Janet Duke School, Basildon	Fri 28/11/14			crossing outside	£5,000.00
		, ,	11/12/2013	LBAS132029	school	-,
					Feasibility Study to	
					ascertain what	
		TI 02/04/44			measures could be	CF 000 00
Revenue		Thu 02/01/14			implemented	£5,000.00
					instead of existing	
					build outs.	
	High Road North, Laindon		11/12/2013	LBAS132033		
					Speed survey to	
Revenue		04/02/2014			ascertain if	£210.00
Revenue	Vange Primary school, London	04/02/2014			location meets	1210.00
	Road		11/12/2013	LBAS132034	criteria for a VAS	
					Installation of	
					bollards to	
	Elizabeth Way j/w Southwell Link,				prevent vehicles	
Revenue	Laindon	Tue 11/11/14			mounting the	£1,000.00
					footway to access	
			14/12/2012		the estate	
			11/12/2013	LBAS132026	Canadaumusuka	
					Speed survey to ascertain if	
					location has	
Revenue		10/02/2014				£210.00
Kevenue		10/02/2014			speeding issue and if so, what	1210.00
	Lee Chapel Primary School, The				measures can be	
	Knares		11/12/2013	LBAS132035	considered	
			11, 12, 2013		Speed survey to	
					ascertain if	
					location has	
Revenue		04/02/2014			speeding issue and	£210.00
		- ,,			if so, what	2223.00
	Cherrytree Primary School, Church				measures can be	
	Road		11/12/2013	LBAS132036	considered	
	Noau	•	+	l	+	
	Noad				Speed survey to	
	noau				ascertain if	
Revenue	Nobu	10/02/2014				£210.00
Revenue	Nobu	10/02/2014			ascertain if	£210.00

Revenue	Billericay Station	Wed 01/04/15	11/12/2013	LBAS132022	Review of existing TROs and waiting areas to have joined up approach to what measures need to be undertaken to enable this area to be enforced by SEPP	£5,000.00
Revenue	Greensted Infant and Junior School, Kirby Road	Tue 30/09/14		LBAS132023	Design for hardening of grass verge area to make it easier for pupils to walk to school	£1,500.00
Revenue	Greens Farm Lane	17/02/2014	11/12/2013	LBAS132038	Speed survey to ascertain if there is a speeding issue at this location	£210.00
Revenue	Wickford Station	Wed 31/12/14		LBAS135005	Real time bus shelter to allow passengers to know what time next bus is arriving.	£9,200.00
Revenue	Perry Street	n/a	24/02/2004	LBAS142009	PV2 pre approved prior to new years budget	£890.00
Revenue	Mountnessing Road	Mon 30/06/2014		LBAS142010	Speed survey pre approved prior to new years budget	£210.00
Revenue	High Road, Laindon Hills	Mon 30/06/2014		LBAS142011	Speed survey pre approved prior to new years budget	£210.00
Revenue	Devonshire Road, Laingdon	Mon 30/06/2014	24/02/2004	LBAS142012	Speed survey pre approved prior to new years budget	£210.00
Revenue	Hill Avenue, Wickford	24/09/2014	28/05/2014	LBAS142004	Speed survey for Vas consideration and 20 mph	£210.00
Revenue	Grange Primary School, Elder Avenue, Wickford	24/09/2014		LBAS142020	PV2 for consideration of Zebra	£890.00
Revenue	Salcott Crescent	24/09/2014	28/05/2014	LBAS142024	PV2	£890.00
Revenue	Church Road JW Southend Road	n/a	28/05/2014	LBAS142027	Speed survey	£210.00
Revenue	All of Basildon		28/05/2014	LBAS144001	Strategic review of cycling schemes	£13,000.00

# High Road North – LBAS 142021

At our meeting of the 30<sup>th</sup> June 2014 the Basildon Local Highway Panel unanimously approved funding for scheme LBAS 142021 which, following the recommendations of a previous Feasibility Study, sought to replace 2 existing build outs on High Road North with speed humps and to improve weight restriction signage applying to High Road North. These measures were recommended to the Panel as a means of preventing HGV and other vehicle users using the road as a 'rat run' and additionally preventing driver collisions with the build outs and neighbouring property.

All Panel schemes require Cabinet Member sign-off and at the Delivery Board of 9<sup>th</sup> July these measures were vetoed by Councillor Bass on the basis that he did not support the introduction of further speed humps on what is a priority 2 route.

Since this decision the Design Team and I have worked to consider alternative measures, whilst Councillor Buckley, Councillor Le Gresley and local residents have continued to stress the urgency with which they view improvements. This culminated in a meeting at Councillor Bass surgery on 30<sup>th</sup> September in which Essex Highways staff worked with a local resident, Councillor Buckley and the Cabinet Members for Highways and Transportation and Maintenance and Small Scheme Delivery, to draw up a new list of proposed measures. This list consisted of the following:

- 1. Rangers should immediately cut back all vegetation obstructing existing weight restriction, and chicane priority signage.
- 2. A build out should be designed and then constructed at the junction with the A127 to deter HGV's from using High Road North at the earliest opportunity.
- Improved and increased signage should be designed and then installed with the aim both of reinforcing the weight restriction on High Road North and instructing HGV drivers to follow the A127 and A176 when travelling to Billericay.

The vegetation cut backs outlined in point 1 have since been arranged and will be completed imminently. Initial designs for measures 2 and 3 will be delivered to the Panel at the meeting of 9<sup>th</sup> October. Should you have any queries, comments or concerns in advance of the meeting, please do not hesitate to contact me.

# **Basildon LHP – Proposed Schemes and Top-ups for 2014/15:**

# **Previously Approved Capital Schemes for Top-ups**

The below scheme was previously approved by the Panel. Recent consultation with both the school and the school crossing patrol has highlighted more extensive lining and legal/administrative work than initially thought. This modest top up should allow for a legally enforceable extension of the existing school keep clear markings, improving visibility when crossing for children, parents and the school crossing patrol.

	ID	Location	Scheme	Initial Allocation (£)	Top up cost (£)
1	LBAS13101 3	Vange Primary School	Extend existing TRO and Keep Clear Markings	£2,000	£2,000

# **Revenue Schemes**

The commissioning of the following schemes would ensure the availability of revenue funds for surveys of the number listed in the remainder of the financial year:

ID	Location	Scheme	Requested By	Estimated Cost
LBAS142044	District Wide	6 x speed survey		£1,800
LBAS142045	District Wide	2 X PV2 survey		£1,800

# **Basildon LHP – Potential Schemes for 2015/16**

In order to ensure an efficient system of scheme delivery it is important that the Basildon Panel assemble a full programme of works in advance of the new financial year (i.e. by March 2015). With this in mind, Panel Members should continue to send any new requests to <a href="mailto:will.price@essexhighways.org">will.price@essexhighways.org</a>.

To prevent any future loss of time and/or misinterpretation of local wishes it is important that Members requests are as detailed as possible and, ideally provided on the LHP scheme request form.

#### **Schemes for Consideration:**

The below schemes would provide the delivery of measures recommended within recently completed Feasibility Studies and Designs:

ID	Location	Scheme	Problem	Justification / Comments	Requested By	Estimated Cost (£)
LBAS15200 1	Hornsby Way, Basildon	The Panel Commissioned feasibility study provides 3 alternative traffic calming options to overcome reported reckless driving: Option A - Speed Cushions, Option B - Raised Junction Plateaus, Option C - Flat Top Road Humps. Panel to consider all options in detail before deciding which, if any, options to implement	Businesses complaining of reckless drivers congregating and using Hornsby Way to race.	Please see Appendix 1 for Feasibility Study	Basildon LHP	£95,485
LBAS15200 2	Kennel Lane, Billericay	Delivery of design commissioned in 2013/14 to provide advanced signage of weight restriction	HGV's using weight resitricted Kennel Lane as a cut through due to questionably located signage	Please see Appendix 2 for diagram	Councillor Twitchen	£10,000
LBAS15200 3	Brightside, Billericay	Delivery of design commissioned in 2013/14 to provide 20mph zone	Concerns about innapropriate speeds in vicinity of school	Please see Appendix 3 for diagram	Councillor Hedley	£12,000
LBAS15200 4	Greenstead Infant and Junior School, Timberlog Lane, Basildon	Delivery of design commisioned in 2013/14 to harden and improve the uneven grass verge	Uneven/unsafe grass	Please see Appendix 4 for design	Basildon LHP	£4,025

In addition, the following scheme requests have been received, but require further information from Panel Members and/or are awaiting an initial site visit by our validating engineer. Therefore the scope, viability and costs of the scheme are not yet defined:

Location	Description
High Road, Langdon Hills	Request for new safety barrier at bus stop close to junction with Shelsley Drive
London Road (A129) subway under Golden Jubilee Way, Wickford	Request for mirrors at subway entrance to improve pedestrian safety
Bridge Road, Noak Bridge	Possible 20mph scheme*
High Road/London Road into Pitsea Town Centre	Request for pedestrian safety improvements*

<sup>\*</sup> Further information required to progress

# **Basildon Local Highway Panel Appendices**

Appendix 1 – Hornsby Way – Traffic Calming Feasibility Study

Recommendations:

Option A - Speed Cushions - £95,485

Option B - Raised Junction Plateaus - £95,485

Option C - Flat Top Road Humps - £95,485

# DC1882 Hornsby Way, Basildon

# 1.0 <u>Brief</u>

Essex Highways have been asked by the Local Highways Panel to investigate the possibility of implementing physical traffic calming measures in Hornsby Way, Basildon to address speeding issues.

The request comes following concerns raised by a number of local businesses who claim that reckless drivers are congregating at Southfields Industrial Estate late at night and weekends and treating the area as a racetrack.

The area has been subject to speeding issues for a number of years and is known to racers locally as the 'Laindon strip'. Police enforcement has increased in recent years, in an attempt to drive away racers. However, the problem remains.

The purpose of this report is to outline suitable measures, inclusive of estimated costs, for the panel's consideration.

# 2.0 Site Location

The site under investigation is Hornsby Way, Basildon, located in a heavily used industrial estate.

The road is a single carriageway industrial road subject to the national speed limit of 30mph by virtue of street lighting, which runs from Seax Way to where it becomes a no through road at its southern most end.

Hornsby Way is located in a heavily used industrial estate and as such is subject to high volumes of traffic, including HGVs, throughout the day.

There are a number of adjoining roads and accesses to businesses along Hornsby Way which again are suspected to serve a high number of vehicles at all times.

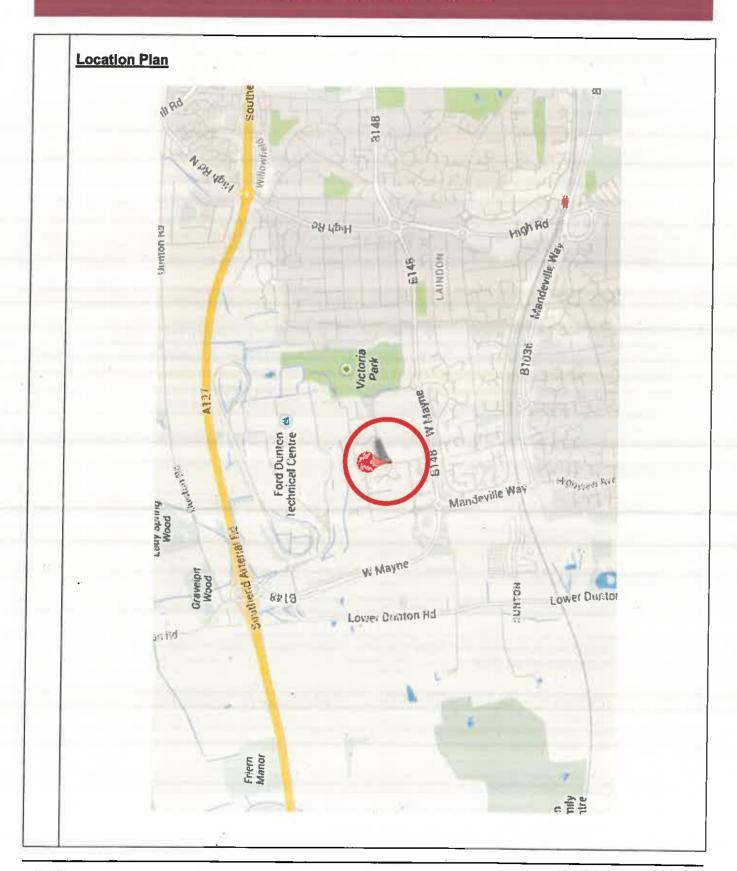


Ariel view



Southern approach

Northern approach



## 5.0 Personal Injury Collision

A study of the Personal Injury Collision (PIC) data for the period from 31/03/2009 to 31/03/2014 revealed no real pattern of road traffic accidents at this location.

The data shows there has been 1 'slight' PIC at this location, involving 2 vehicles and resulting in 1 casualty.

The accident occurred approximately 25 metres south of its junction with Hornsby Square.

# 6.0 Speed and traffic flow data

A 7-day automatic traffic count on Hornsby Way, Southfields Ind Est, Basildon, commencing Tue 22 Apr 2014, recorded 6,186 vehicles travelling southbound and 6,357 northbound vehicles, with weekday daytime 85%iles of 26.3mph and 27.4mph respectively. The posted speed limit of 30mph was exceeded by 12.6% of southbound vehicles and 13.3% of northbound vehicles. The seasonally adjusted, combined annual average daily traffic (AADT) value is 1,852 vehicles.

Refer to appendix C for further details.

#### 7.0 | Site Observations

#### Street furniture

None present.

#### Pavements/Drainage

- The carriageway is constructed of reinforced concrete bays. All bays and joints appear
  to be of sound condition with some minor cracking evident. Scarring from utility works
  is apparent towards the southern end. However, reinstatements look to be of a
  reasonable standard.
- Footway provided on western side of carriageway only. Surface course and kerbs all appear to be in good condition, again with some minor scaring from utility works. No vehicle overrun from larger vehicles observed.
- Remaining drainage is in good working order with no reported historical problems of flooding identified. A missing gully grate near its junction with Fenton Way was identified at the time of the site visit. The Essex Highways maintenance team are aware and a defect has been logged.

#### <u>Lining</u>

It was observed that all existing lining is heavily worn and would fall below the < 70% of marking remaining visual assessment criteria as prescribed in Volume 8 section - TD 26/07 of the DMRB.</li>

#### Signage

 Existing signage is minimal. New signage to be included as part of the proposed road layout changes.

# 8.0 Economic Analysis

The estimates for the proposed works are based on the 2013/14 Essex Highways estimating tool. It should be noted that these estimates are only for guidance and may change following the target costing process.

# Option 1

- Civils £87,485.35
- Design & supervision £5000
- Stage 2, 3 & 4 Safety Audits £3000

#### Option 2

- Civils £87,485,35
- Design & supervision £5000
- Stage 2, 3 & 4 Safety Audits £3000

#### Option 3

- Civils £87.485.35
- Design & supervision £5000
- Stage 2, 3 & 4 Safety Audits £3000

## 9.0 Options

Having carefully considered the panels aspirations and options available, three initial designs have been prepared. Refer to appendix A for Initial Designs;-

- DC1-1882-00-001
- DC1-1882-00-002
- DC1-1882-00-003

#### DC1-1882-00-001

Option A offers the simplest and most effective form of traffic calming for smaller vehicles, speed cushions. Unlike humps and raised tables they are more suitable for built up areas likely to be trafficked by larger vehicles.

Whilst they might not slow speeds to the same extent as humps and raised tables they do allow the opportunity for wider vehicles to straddle them, thus giving a smoother ride. This will need to borne in mind given the high number of larger wheel based vehicles expected at this location

Opting for speed cushions would also negate the need for additional drainage as carriageway channels would remain clear.

#### DC1-1882-00-002

Option B shows raised plateaus at the junctions of Fenton Way and Bramston Way. Raised junctions are similar to speed tables but cover an entire junction, with ramps on all approaches. They are usually flush with the footway providing a safer crossing point for pedestrians. They also calm two streets at once, without the loss of valuable on-street parking.

Raised junction plateaus however, are not always welcomed as such measures may cause uncomfortable turning movements as a result of not being able to negotiate the ramps straight on (a particular problem for larger vehicles).

This form of traffic calming would require additional drainage to be factored into any detailed design, which could prove costly.

#### DC1-1882-00-003

Option C includes a more common form of traffic calming, flat top humps, located at 3 sites along Hornsby Way. Similar to road humps they are longer with a flattened top, which can sometimes be used to give pedestrians a level crossing between footways.

It should be noted that flat top humps are particularly effective when slowing down larger

wheel based vehicles, which in this case could prove problematic given the areas main function and expected high number of larger vehicles.

As with the raised junction option, drainage will need to be considered as part of the detailed design.

NOTE:- In accordance with the Local Transport Note 1/07 for Traffic Calming, the Local Highway Authority should satisfy itself that the lighting is to the standard required for the introduction of any new traffic calming features.

#### Road Safety Audit

As with all highway improvement schemes, the three proposals have been road safety audited to ensure their suitability. It is recommended that the results of which are reviewed before making a final decision.

• Refer to Appendix D for Road Safety Audit Report

## Traffic Regulation Orders and Formal Consultation

To allow enforcement of the proposed traffic calming measures, a Traffic Regulation Order (TROs) will be required, therefore full consultation with the local community and emergency services must take place as they must be made aware of any negative impacts that a scheme comprising physical measures might have. This may include noise, discomfort or exclusion for certain user groups, including local disability/access groups, loss of parking in some instances and changes to the visual environment. If road humps are used within a scheme, all physical measures within the scheme will be subject to both informal and formal consultation.

#### **Utility Diversions**

Utility plans indicate existing underground equipment in the area, however, it is unlikely that diversion works would be required as a result of the three proposals..

Refer to Appendix B for utility plans.

# Recommendation

It is suggested that each option be carefully considered by the Local Highways Panel before deciding on which, if any, to develop further.

It should be noted that when assessed by the road safety team, concerns that the introduction of traffic calming along Hornsby Way wouldn't necessarily address the issue but relocate it onto adjoining roads were raised.

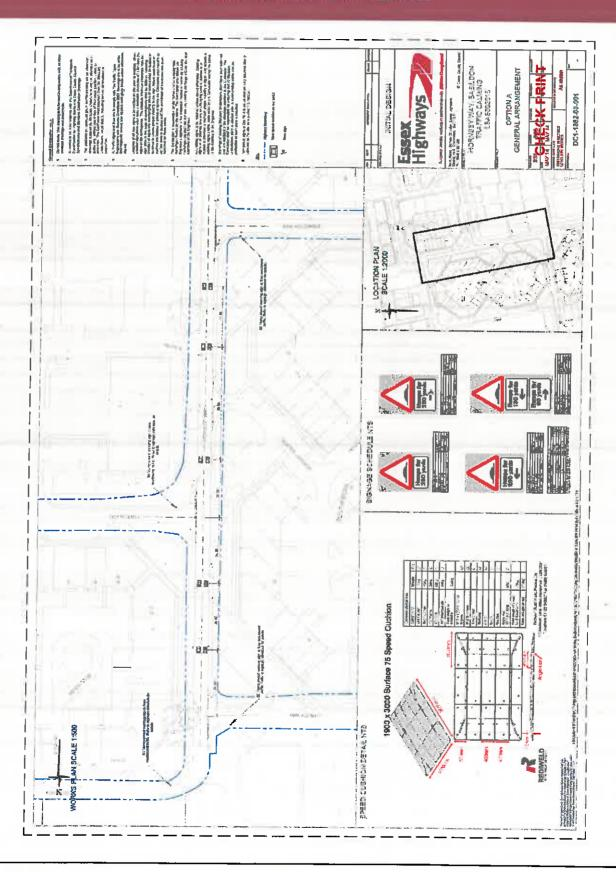
Control Date: 31MAR12

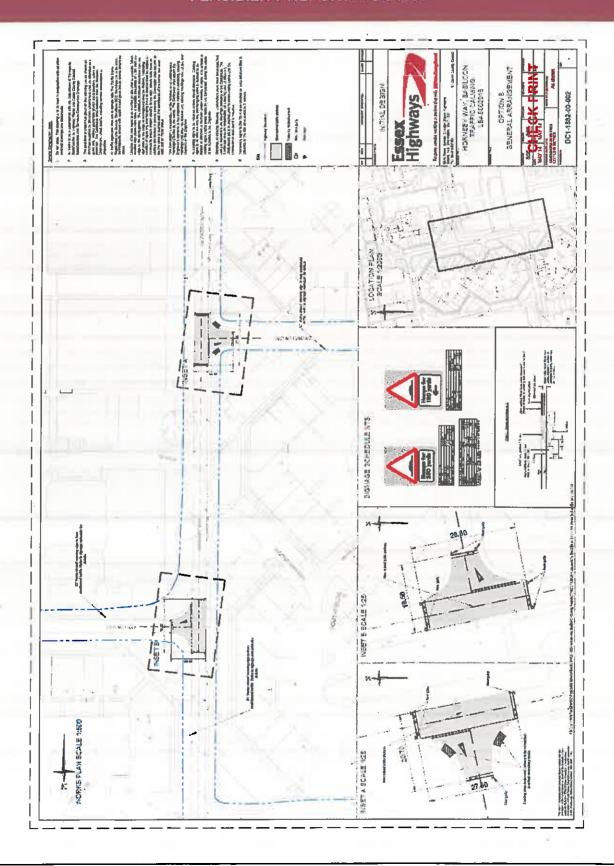
# FEASIBILITY REPORT - DC1882

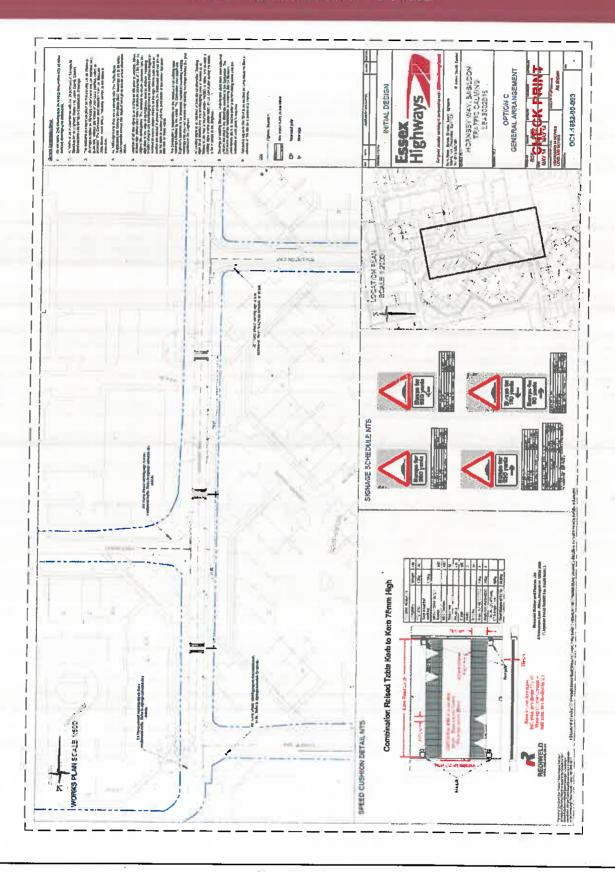
It is advised that should traffic calming be installed, vehicle speeds on all adjoining roads be reviewed upon completion of the works.

Prepared by: Brad Ellis Date: 23<sup>rd</sup> July 2014


Appendix A

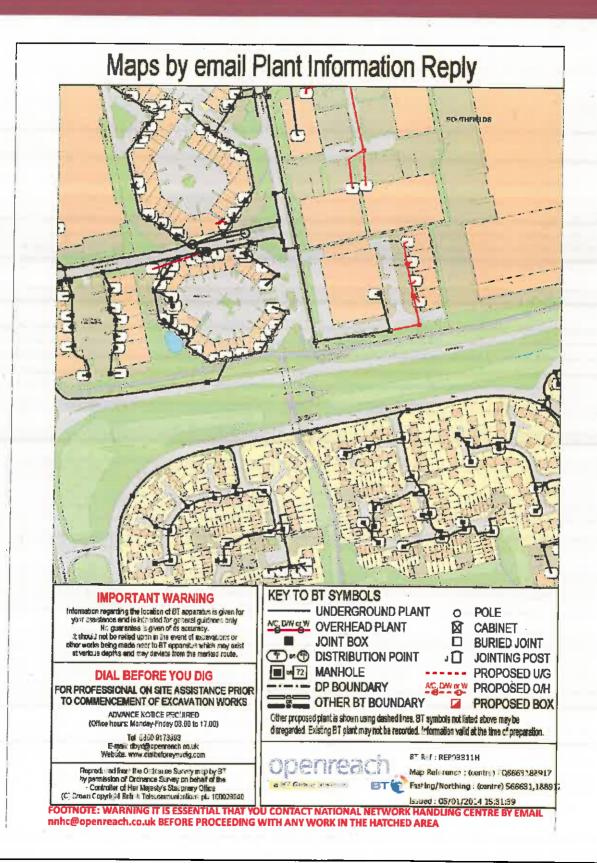


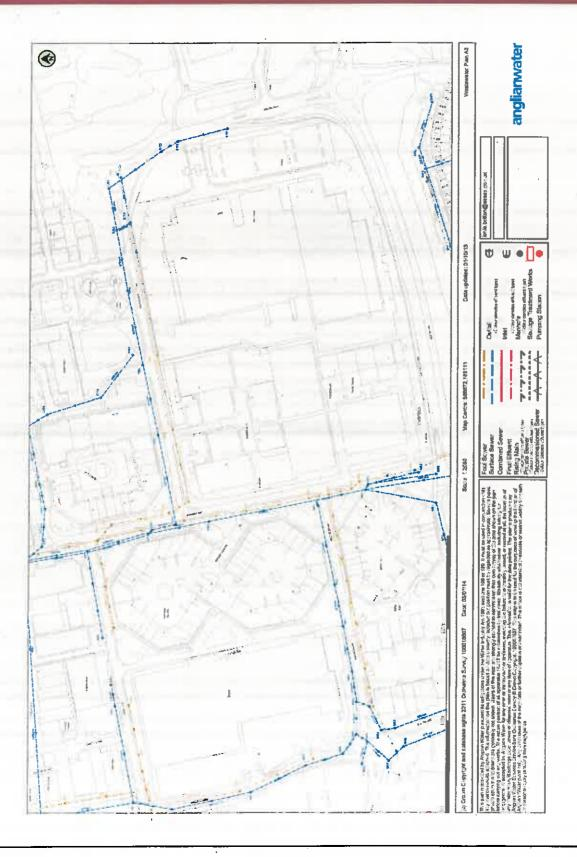


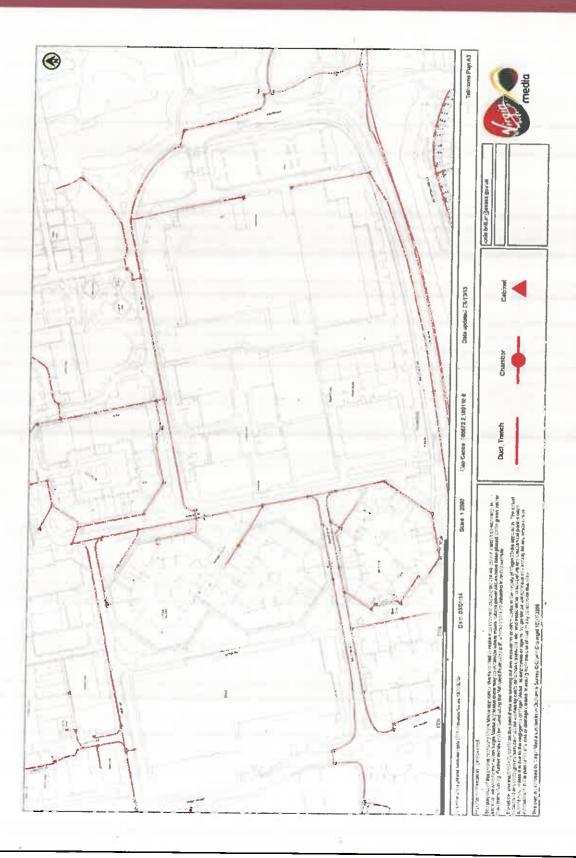


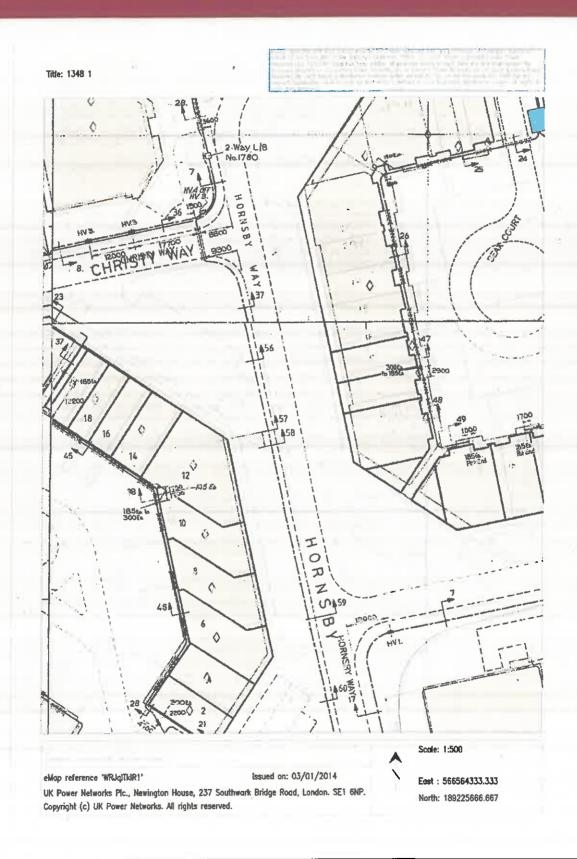
## Appendix B

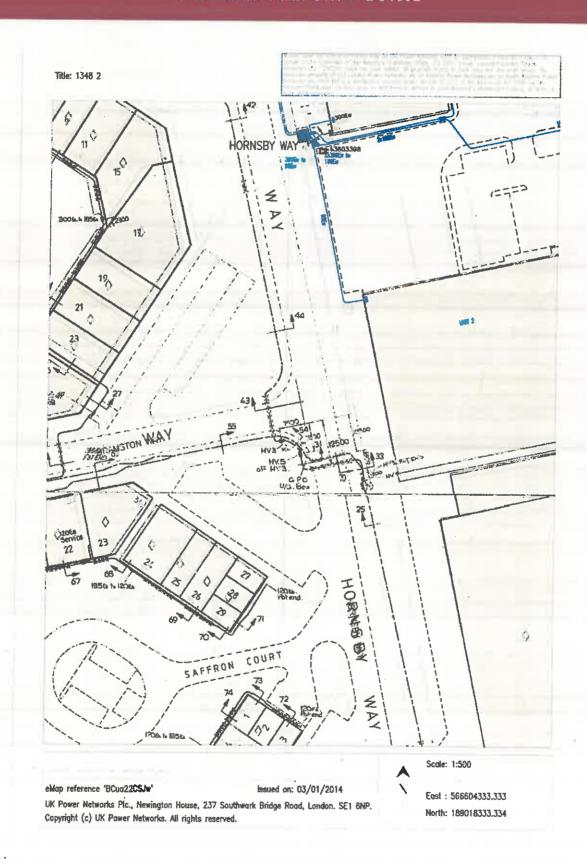


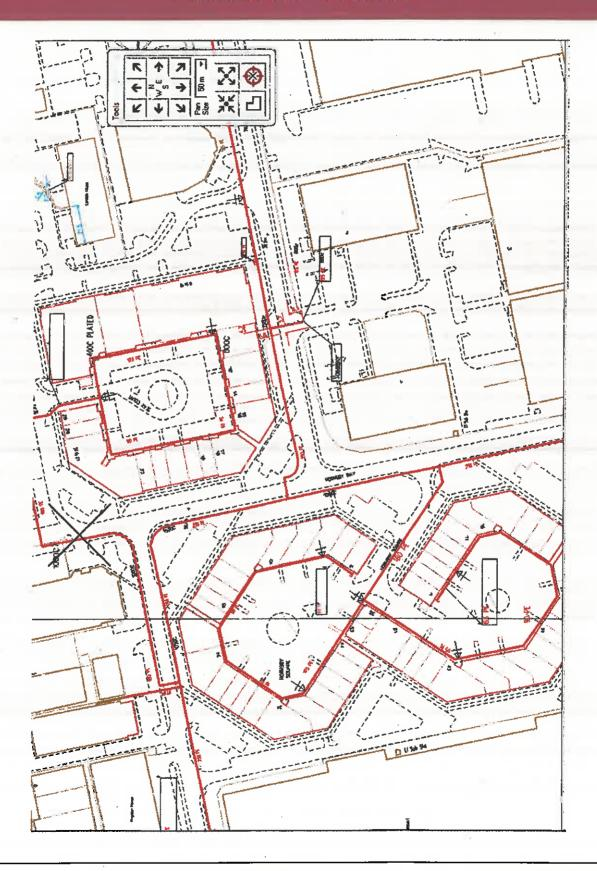


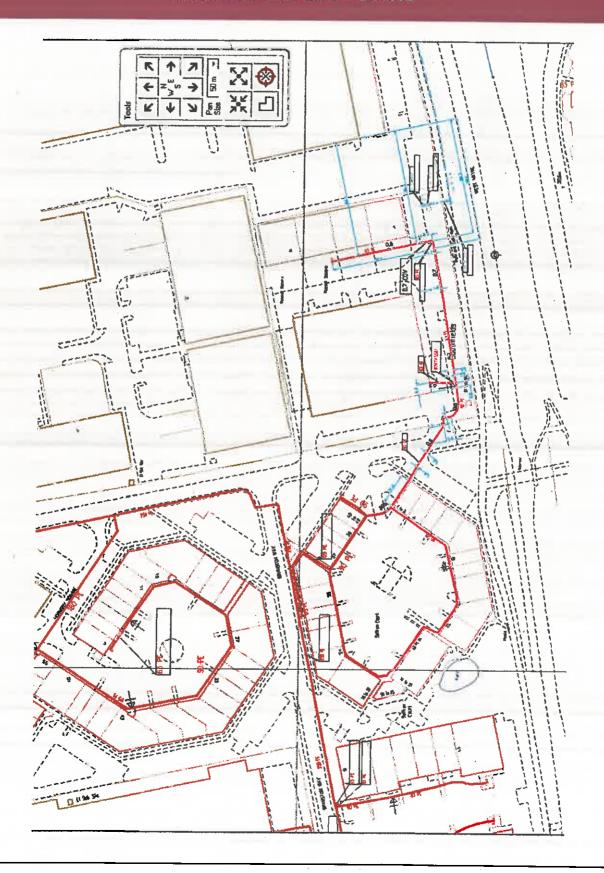


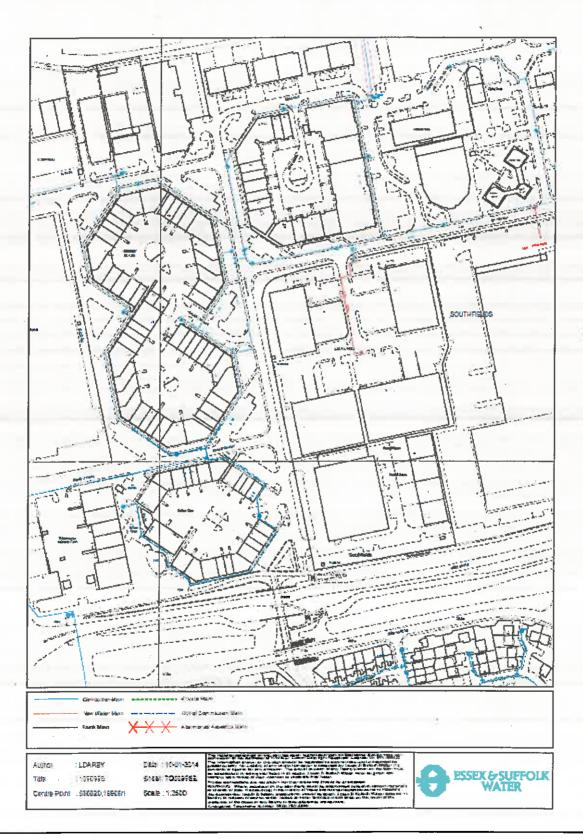












#### FEASIBILITY REPORT - DC1882

#### Appendix C

POLICE PSCATION USC DEAC. STATE SATE ENG SATE SATE UNIT SATE POLITE

14372 La HSDON ATCO3 - Hum also Way, Southfields find Bal, Similalan Bibm 5 of Femice Way Tun 22 Apr., 2018 Mon 28 Apr., 2014 30mph

SUMPLY THE 7-tier ATC, 15min periods, 10 veh. diesem



A Polling milts and in the Thomas was not also see by When, he of Thomas and Ent. A Follow mill rimarks from his case on the subserved where, described to lead that, flowed does, or commonstage flow 20 for Filical, was made of a fulfill well-bittle becaused any countil from the lead of 20 for post of the control of the support of the control of the contr

#### Summary




The contributed some man are the fest absent the test introcess, and age support, AAVT and 65 tible a mountail or to the dissociation countributes is to province with themself the recommend date.


The successibility below equality of without first details relating openling police is agree and probabled that a effici-

SPATE OCIED Total recur deal uphases
Are delly a furne funed on 7 ders)
Are delly sound (7 ders)
Are one delly sound (7 ders) 6,386.0 643.7 32.2 inph 32.2 inph 12.6% Aug semilal or western Heimstell, August 444 years of the Parker (H. Andrea) Aug 1. or work-lang 2 and 144 and 1777, 1870; Aug 1. or work-lang 858 August 64, 02,00 (1900) 2.3 Percentage of total volume. Percentage of HCVs Mot a Smilg-rates Stee results





### Daily volumes





The control of the state of the





Essex County Council Highways & Transportation Design & Consultancy Services

Form DCS 021

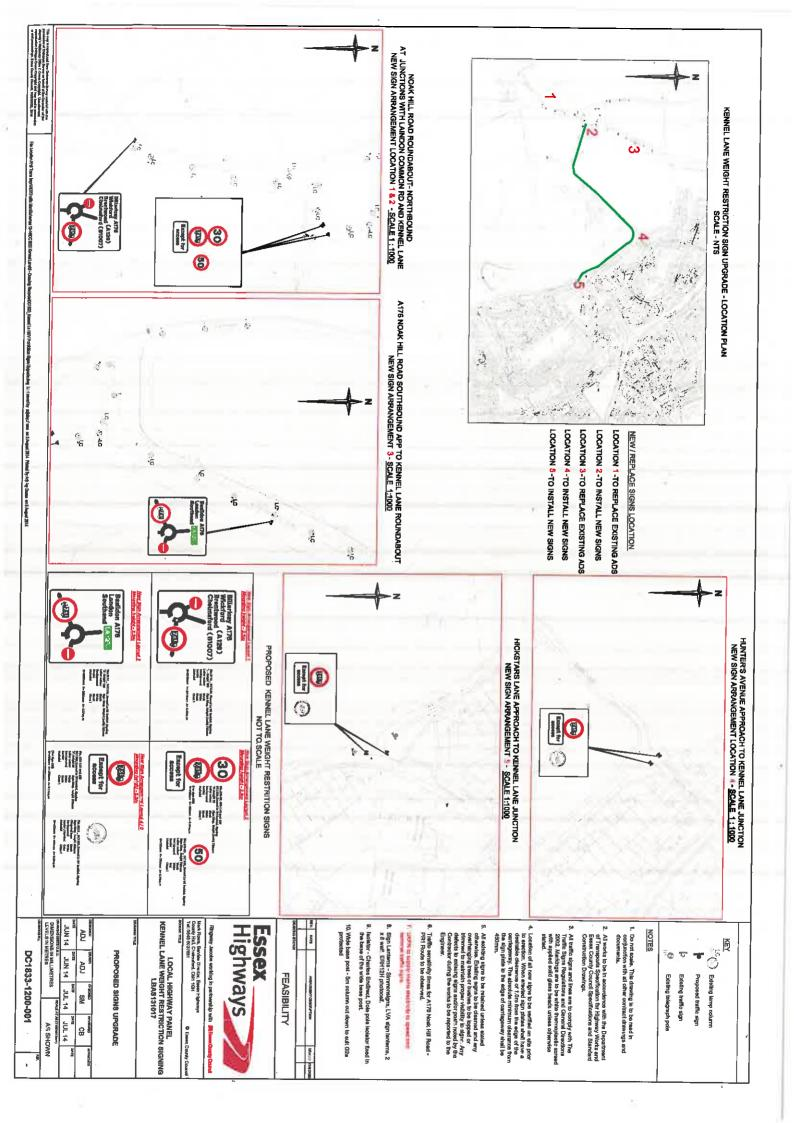
FEASIBILITY REPORT - DC1882

## **Basildon Local Highway Panel Appendices**

Appendix 2 – Kennel Lane Billericay – Weight Restriction Signage Design

Delivery Estimated Cost: £10,000

e 9

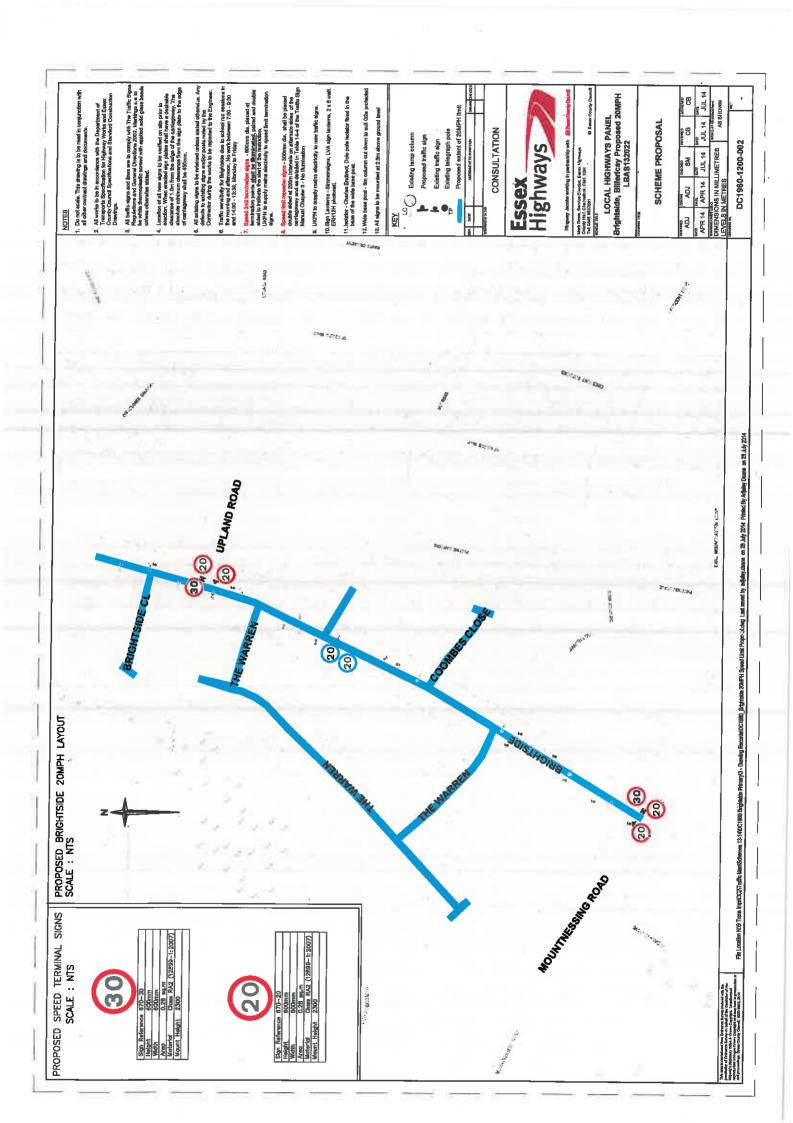


# **Basildon Local Highway Panel Appendices**

Appendix 3 -Brightside, Billericay - Design of 20mph Zone

Delivery Estimated Cost: £12,000

2.11 .e. 39 =



### **Basildon Local Highway Panel Appendices**

Appendix 4 –Greenstead Infant and Junior School – Design to harden and improve grass verge

Delivery Estimated Cost: £4,025



**SITE PHOTGRAPHS** 

JOB NUMBER:

DC3080

SITE NAME:

Greenstead Inf & Jnr School Verge hardening

LOCATION:

Timberlog Lane, Basildon



Photo No. 1. - General View of Verge and Footpath



Photo No. 2. - View North End of Verge Showing missing and Uneven Edge Stones



**SITE PHOTGRAPHS** 

JOB NUMBER:

DC3080

SITE NAME:

Greenstead Inf & Jnr School Verge hardening

LOCATION:

Timberlog Lane, Basildon



Photo No. 3. - View of South End of Verge Showing Degree of Setlement Within Verge.



Photo No. 4. - Close-up of Broken Water Meter Cover.

